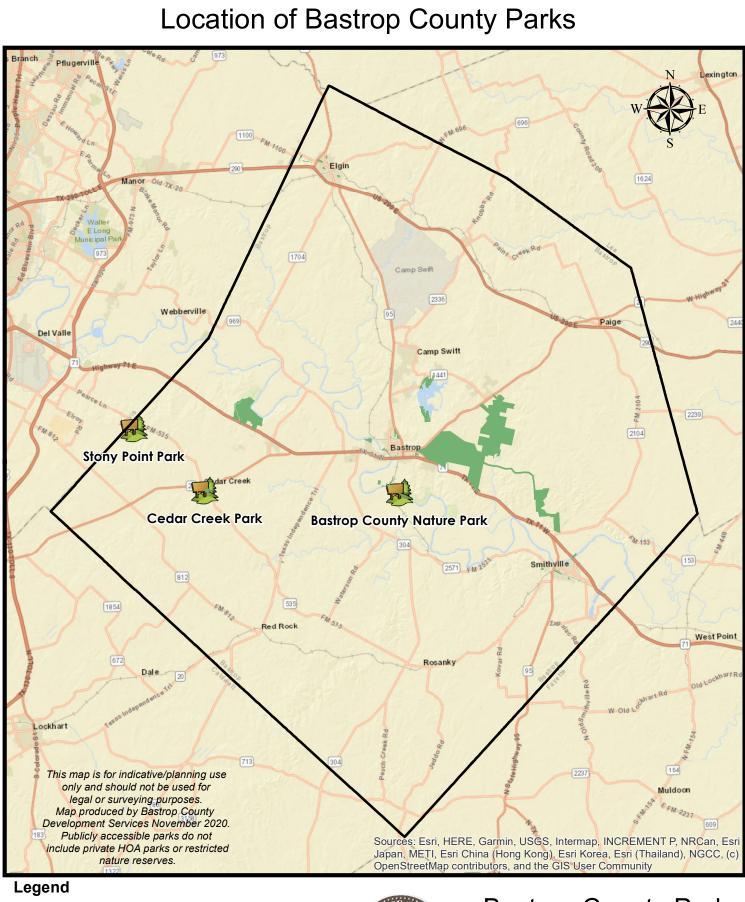
Bastrop County Parks and Open Space Master Plan 2021-2031 Community Outreach Map Book

Updated December 2020

Note on GIS Map Data

In 2018 and 2019, Bastrop County participated in the development of the Healthy Parks Plan for Travis, Bastrop and Caldwell Counties. The plan was funded by the St David's Foundation and led by the Trust for Public Land (TPL) with assistance from Asakura Robinson and TBG Partners. As part of this initiative, a GIS Based Decision Making Portal was produced in order to allow local decision makers to identify parkland development areas and projects based on their values and priorities. A number of the maps shown in this book have been created utilizing GIS data developed as part of that planning effort.

The Healthy Parks Plan Portal and documentation can be found here - <u>http://web.tplgis.org/healthyparksplan/</u>



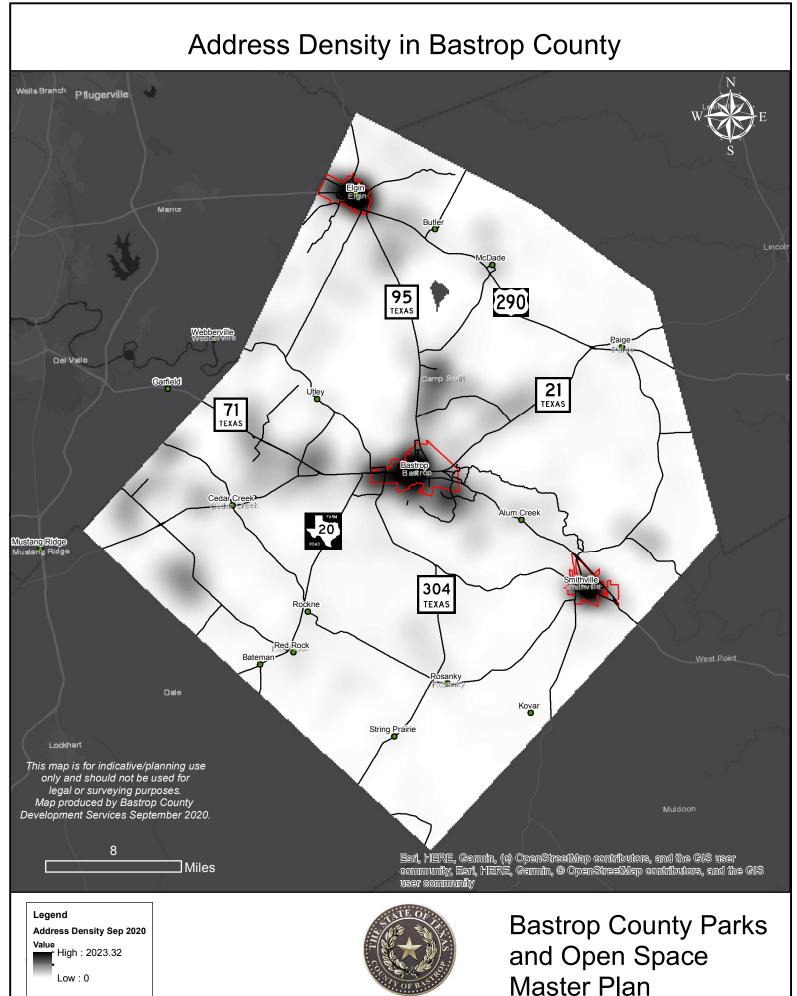


Bastrop County Parks (owned and managed by BC)



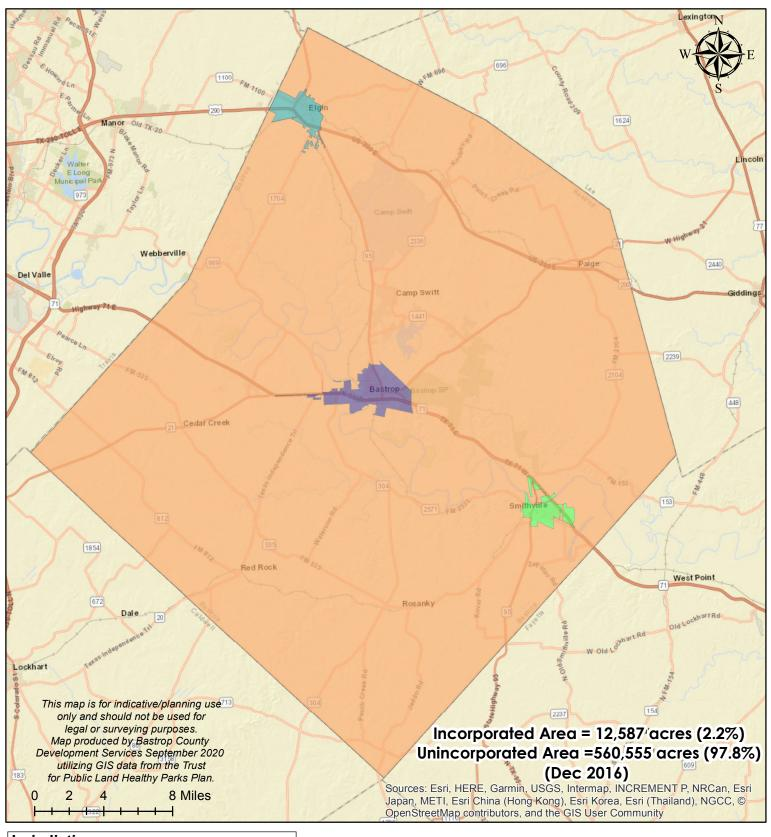
Publicly Accessible Parks in Bastrop County





City Limits	

"Incorporated" vs "Unincorporated" Bastrop County

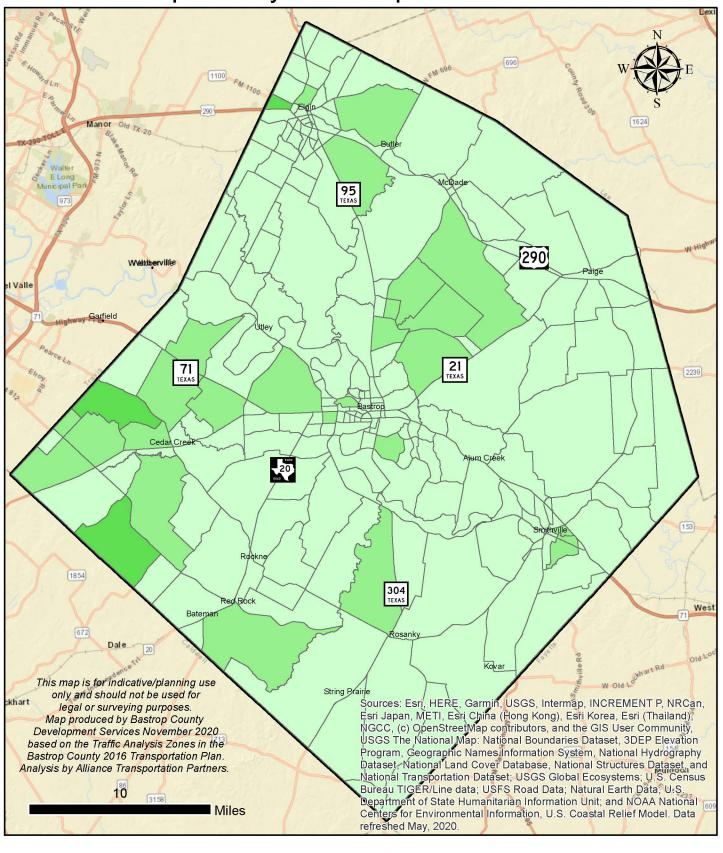


Jurisdiction

UNINCORPORATED BASTROP COUNTY
(INCORPORATED) CITY OF BASTROP
(INCORPORATED) CITY OF ELGIN
(INCORPORATED) CITY OF SMITHVILLE



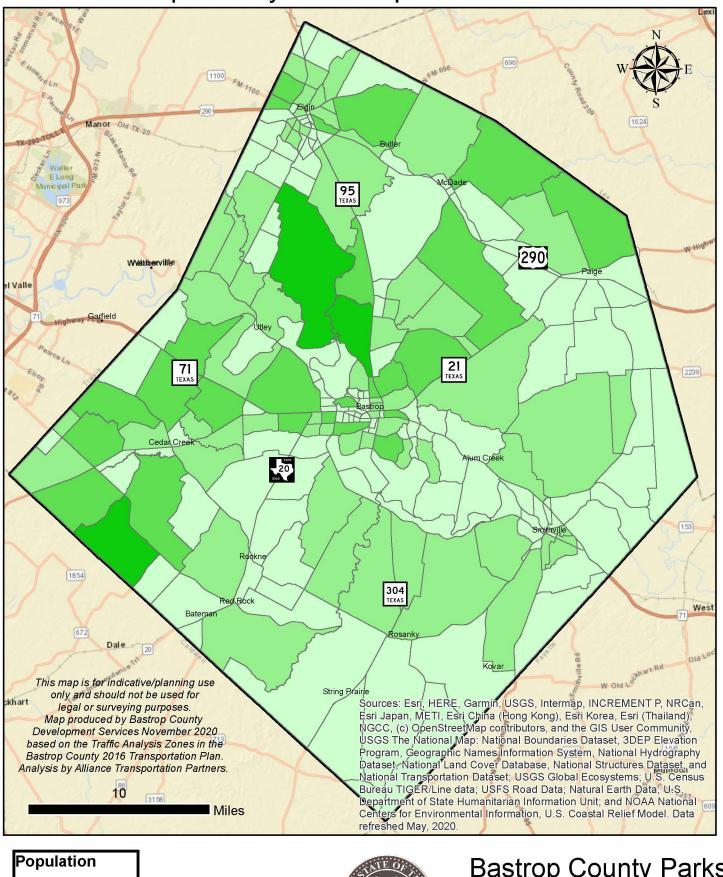
Bastrop County 2010 Population Distribution




Population 0 - 716 717 - 1,900 1901 - 4,352

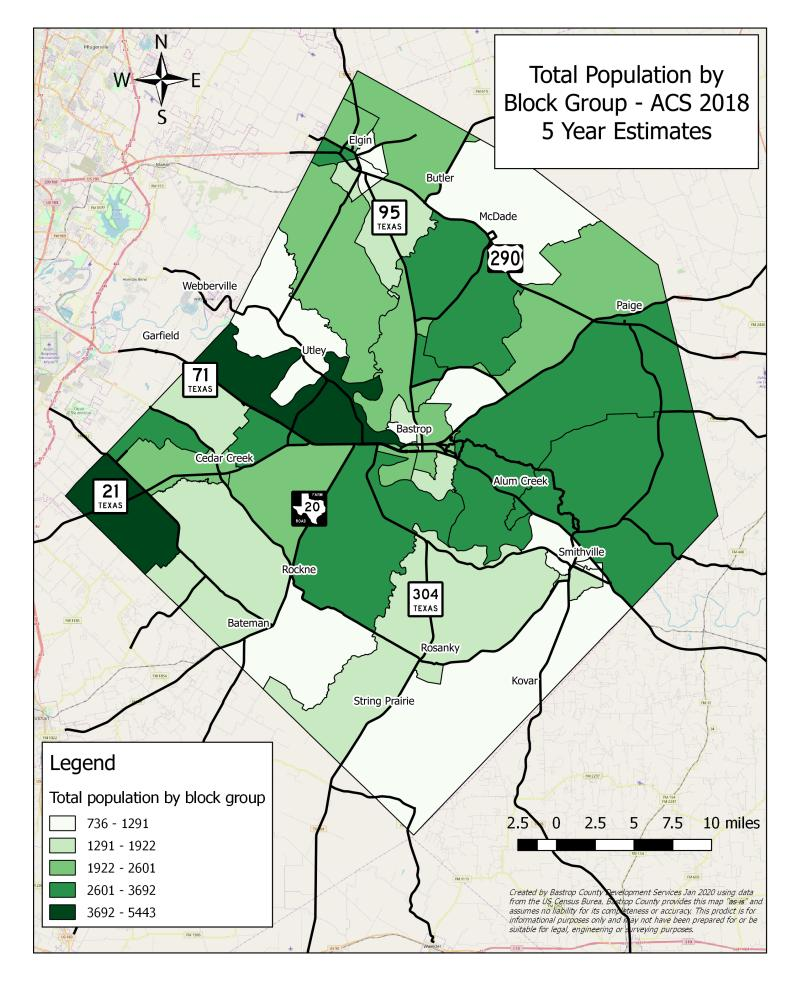


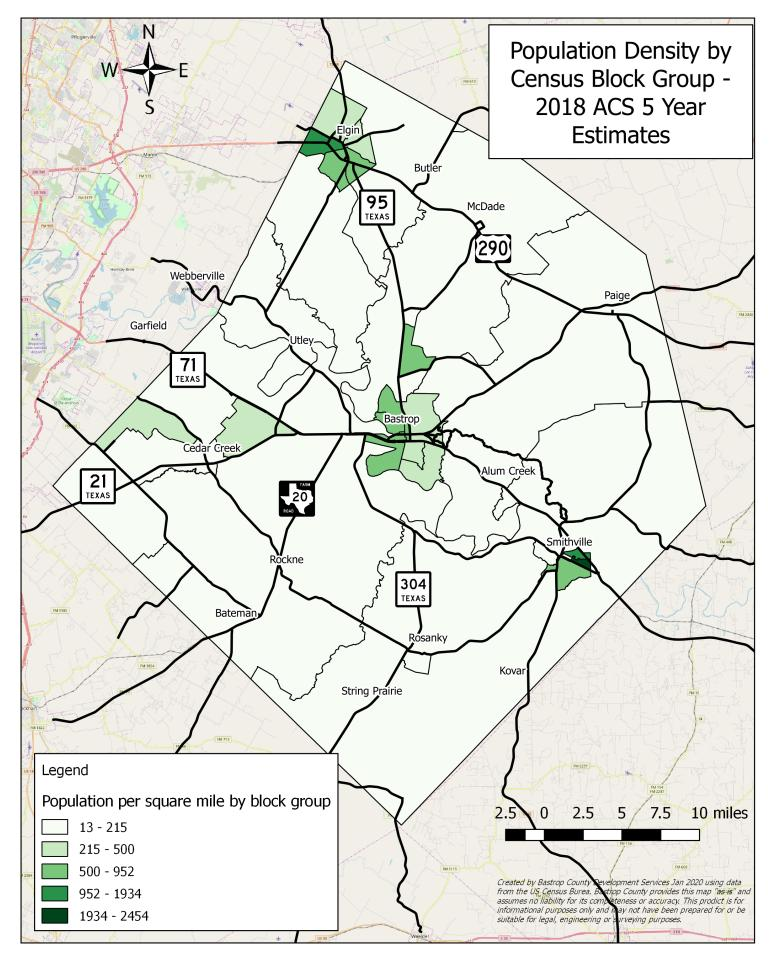
Bastrop County 2040 Population Distribution

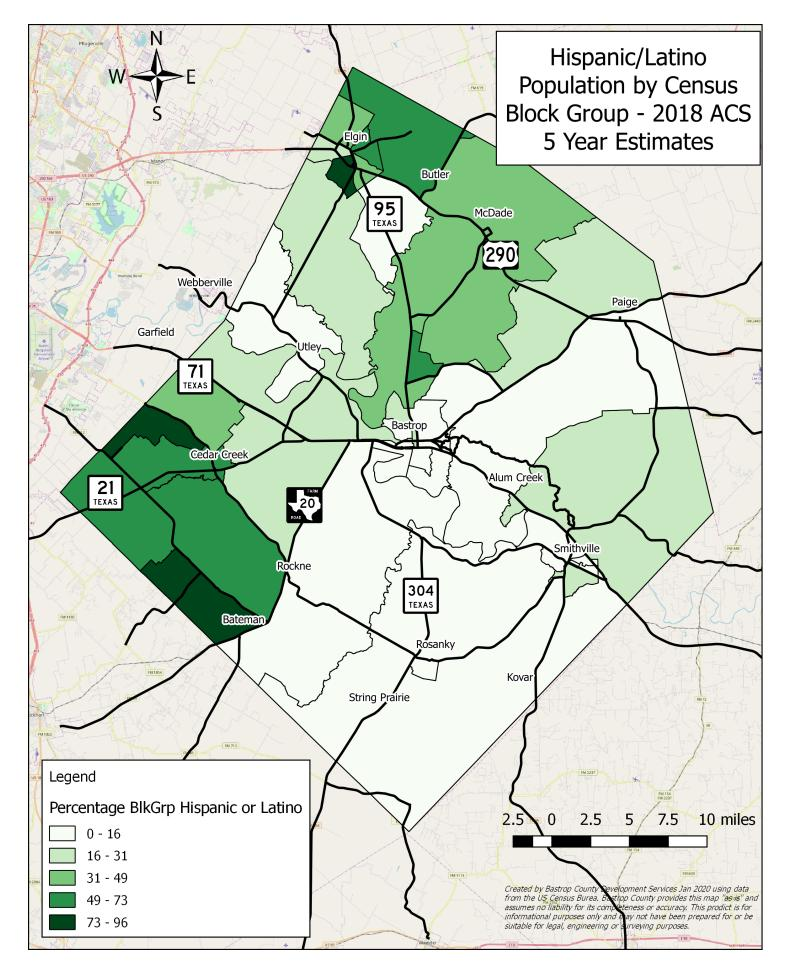




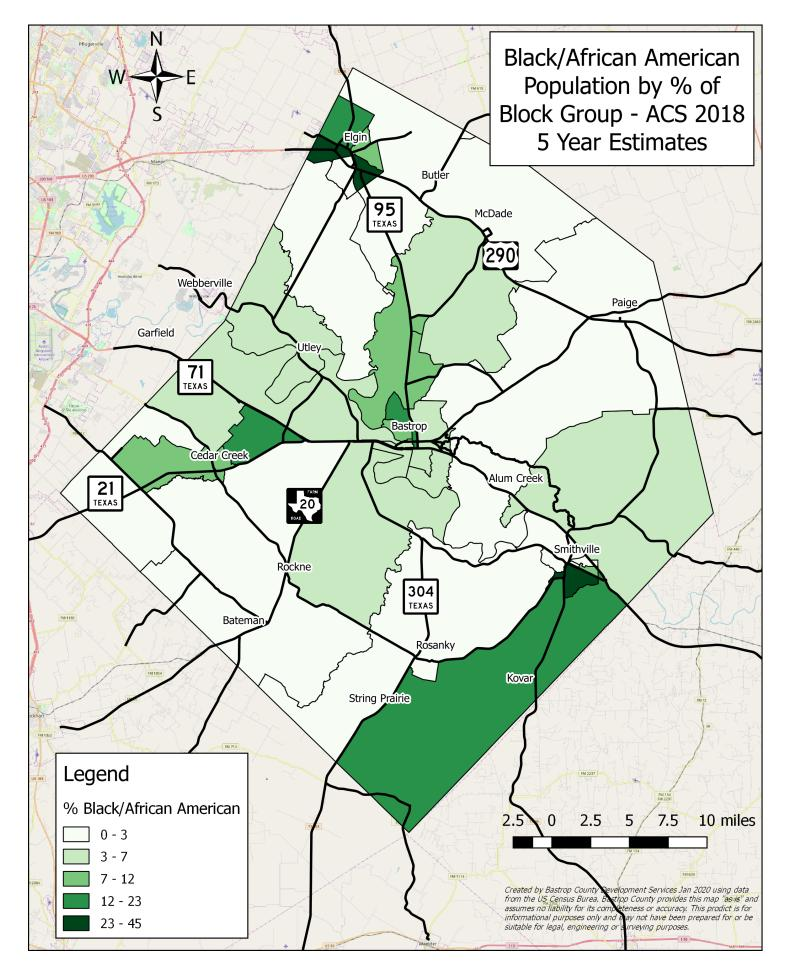


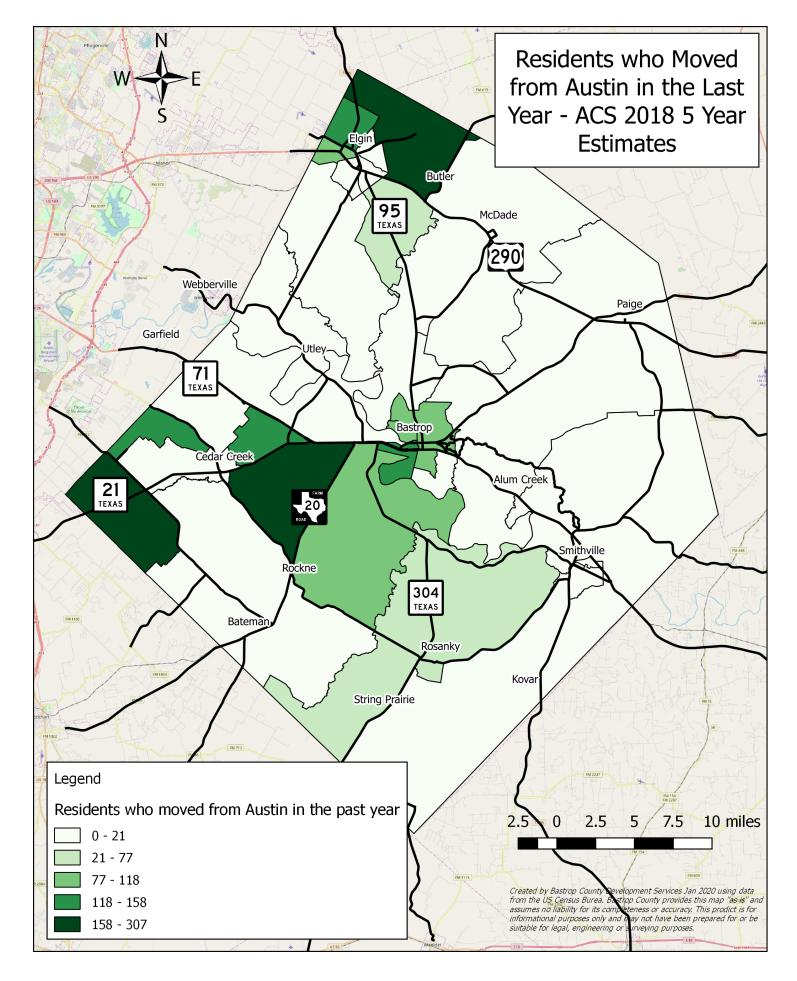




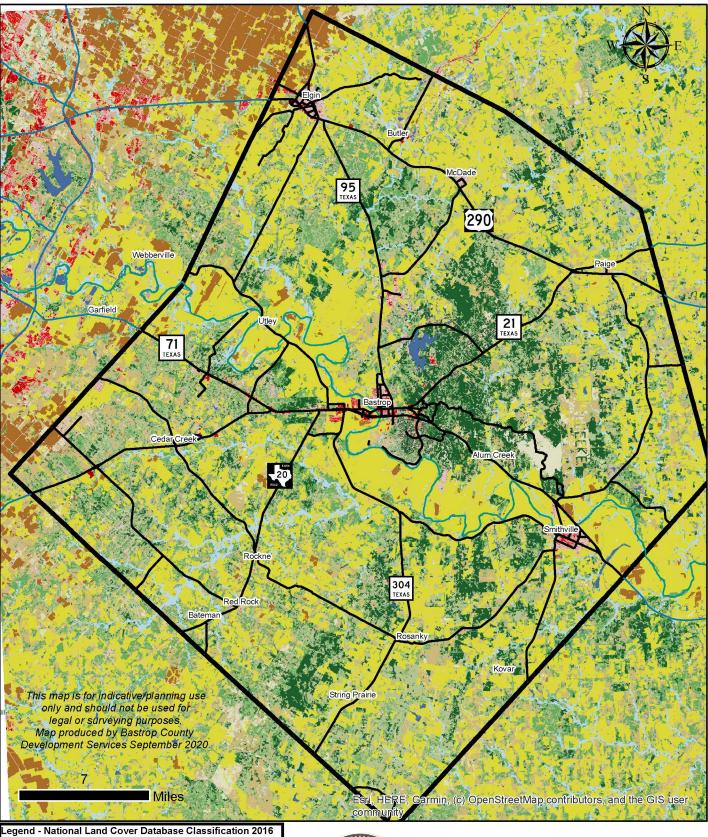


Bastrop County Parks and Open Space Master Plan 2020-2030





Land Cover (National Land Cover Database 2016)



- 11 Open Water

 21 Developed, Open Space

 22 Developed, Low Intensity

 23 Developed, Medium Intensity

 24 Developed, High Intensity

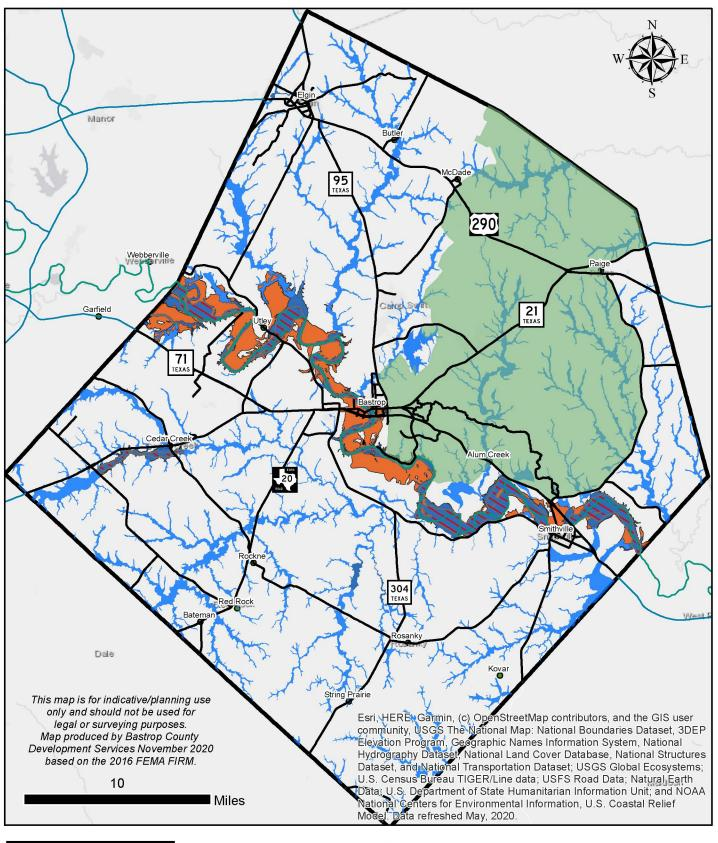
 31 Barren Land (Rock/Sand/Clay)

 41 Decidious Forest

 42 Evergreen Forest
- 43 Mixed Forest
 52- Shrub/Scrub
 71 Grassland/Herbaceous
 81- Pasture/Hay
 82 Cultivated Crops
 90- Woody Wetlands
 95 Emergent Herbaceous Wetlands



Bastrop County Environmental Constraints

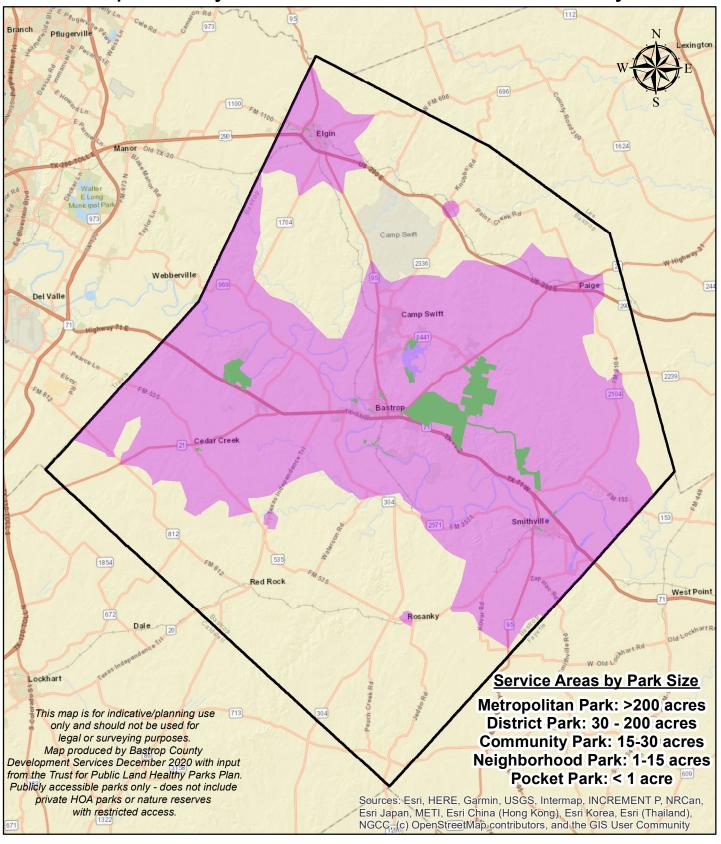


Legend


LPHCP Area (Houston Toad) Floodway Special Flood Hazard Area 0.2% Annual Flood Chance Hazard 1% Annual Flood Chance Hazard (Zone A) 1% Annual Flood Chance Hazard (Zone AE)



Bastrop County Land within Service Area of Any Park

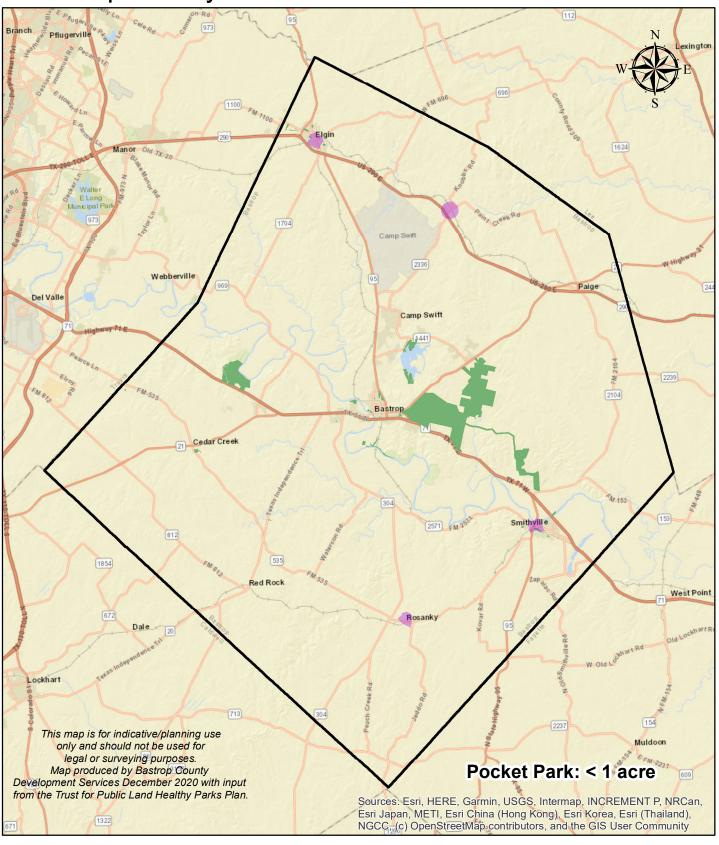


Legend

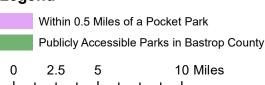




Bastrop County Land within 0.5 Miles of a Pocket Park



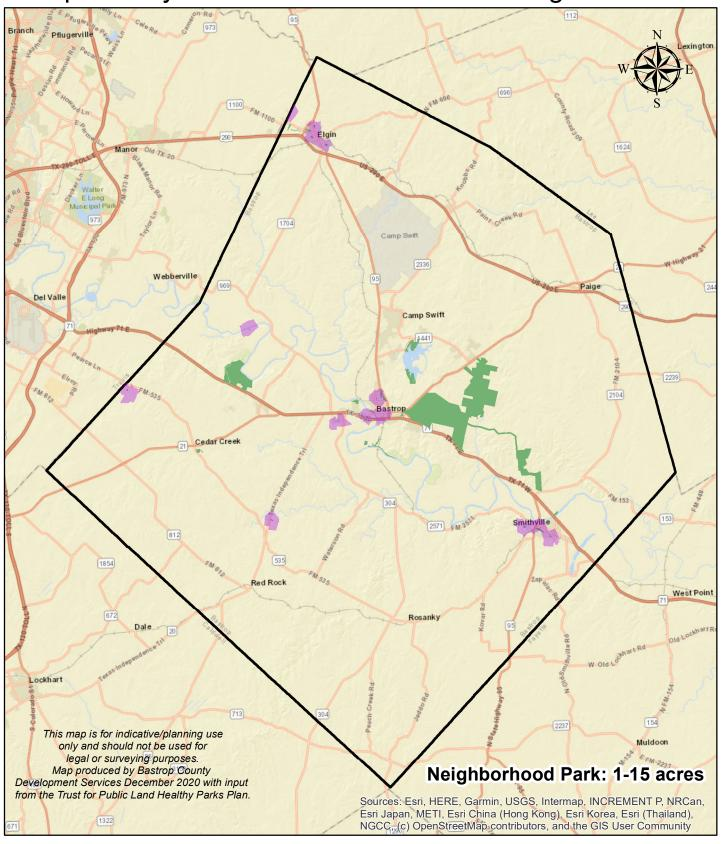
Legend



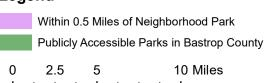
10 Miles



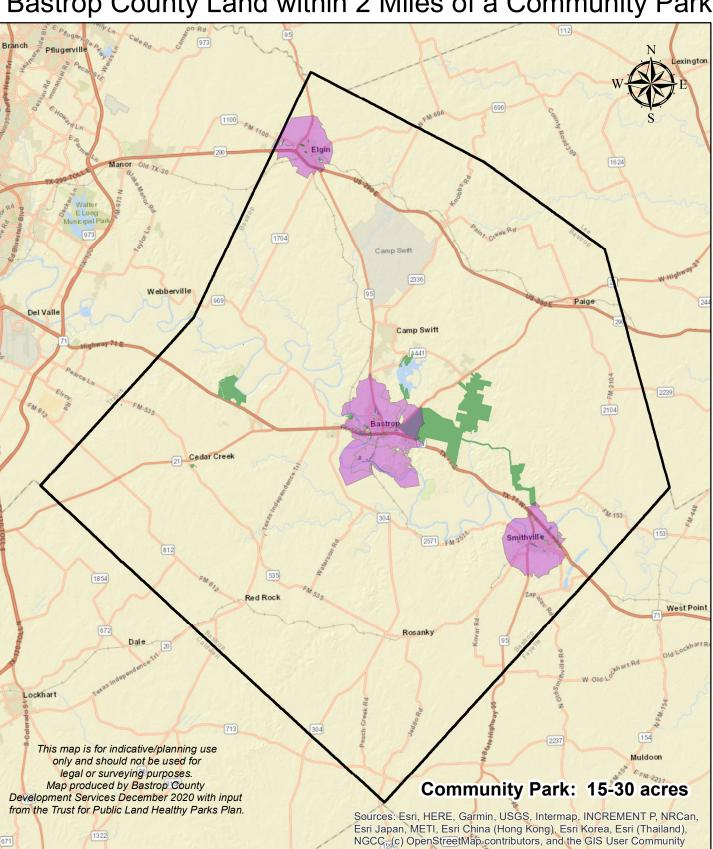




Legend








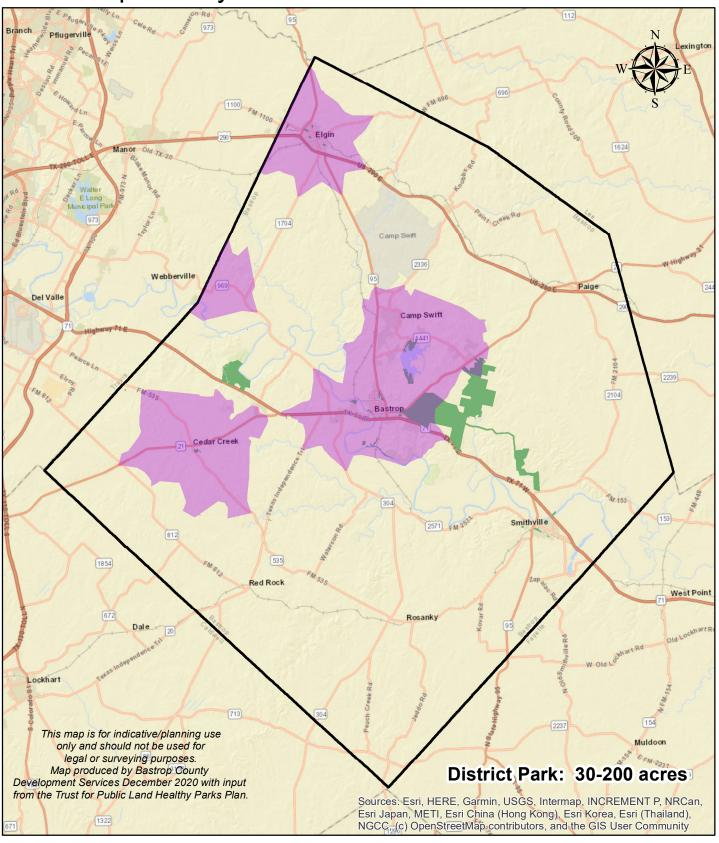
Bastrop County Land within 2 Miles of a Community Park

Legend






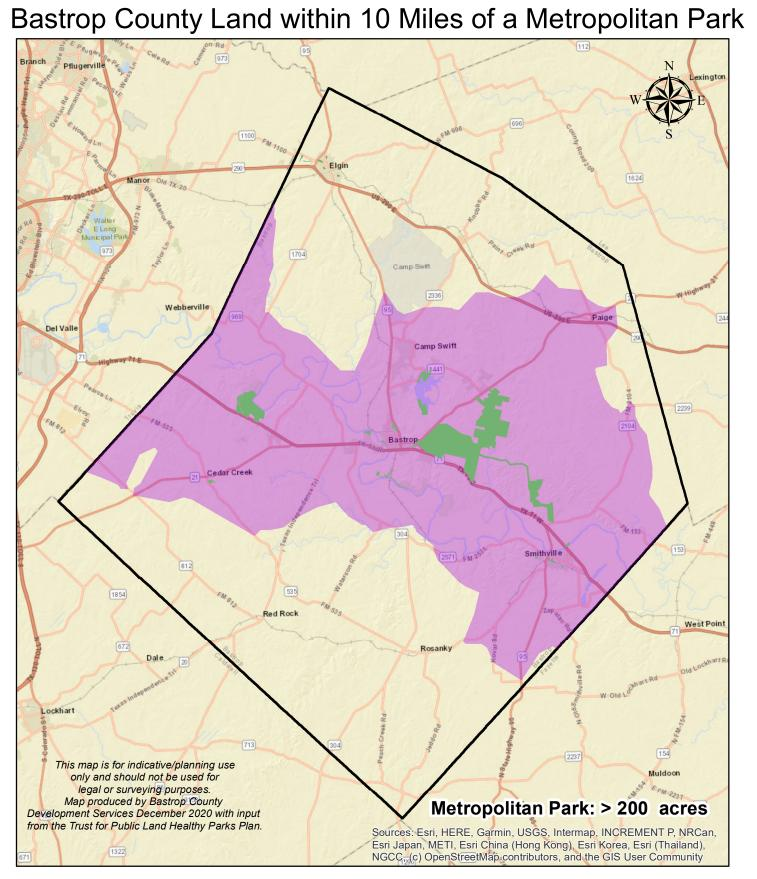
Bastrop County Land within 5 Miles of a District Park




Legend





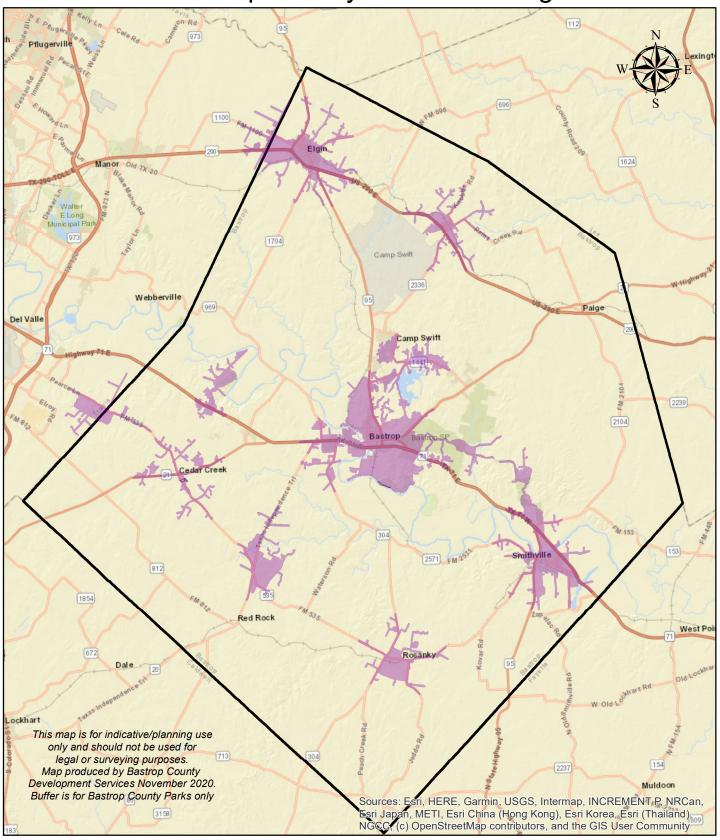


Legend






Parks in Bastrop County - 3 Mile Driving Distance

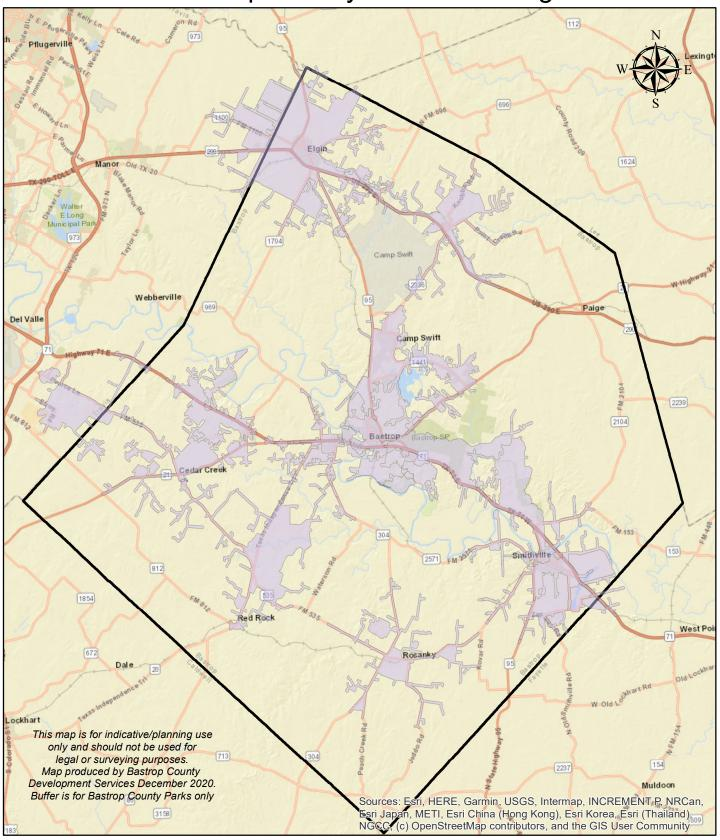


Legend






Parks in Bastrop County - 5 Mile Driving Distance

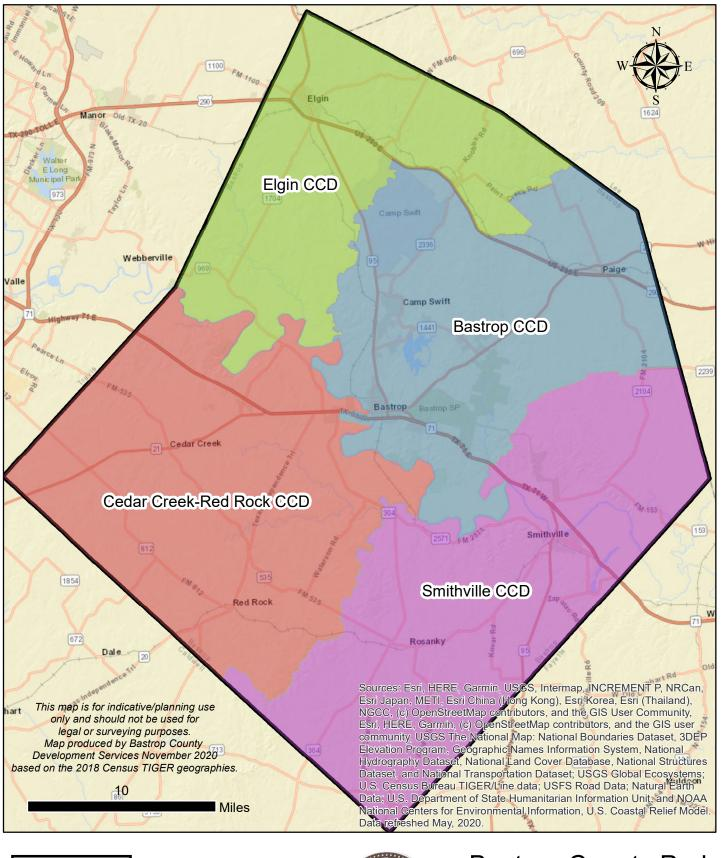


Legend





Census County Divisions/ Planning Areas



Legend Census County Division Bastrop CCD Cedar Creek-Red Rock CCD Elgin CCD Smithville CCD

